

# Vinton County, Ohio Highway Map

Built in 1874

Renovated in 2003



**HISTORIC PONNS HUMPBACK COVERED BRIDGE**

SADLEY DESTROYED BY ARSON IN 2013




County Engineer, Ronald M. Sharrett, P.E., P.S.

Phone: 740-596-4571 ext. 242

Email: [engineer@vintonco.com](mailto:engineer@vintonco.com)

Fax: 740-596-2850



Vinton County Engineer's Office  
Vinton County Courthouse  
100 East Main Street  
McArthur, OH 45651

Stamp



**Vinton County**

- U.S. Highway
- State Highway
- County Highway
- Township Road
- Township Route
- Right of Way
- Village Road
- House Numbering System
- Private Road
- Township Line
- County Line
- U.S. Highway
- State Highway
- County Route
- Point of Interest
- Covered Bridge
- Cemetery
- Green Land
- Airport
- Water
- Village
- School
- Police
- Library
- Fire Station


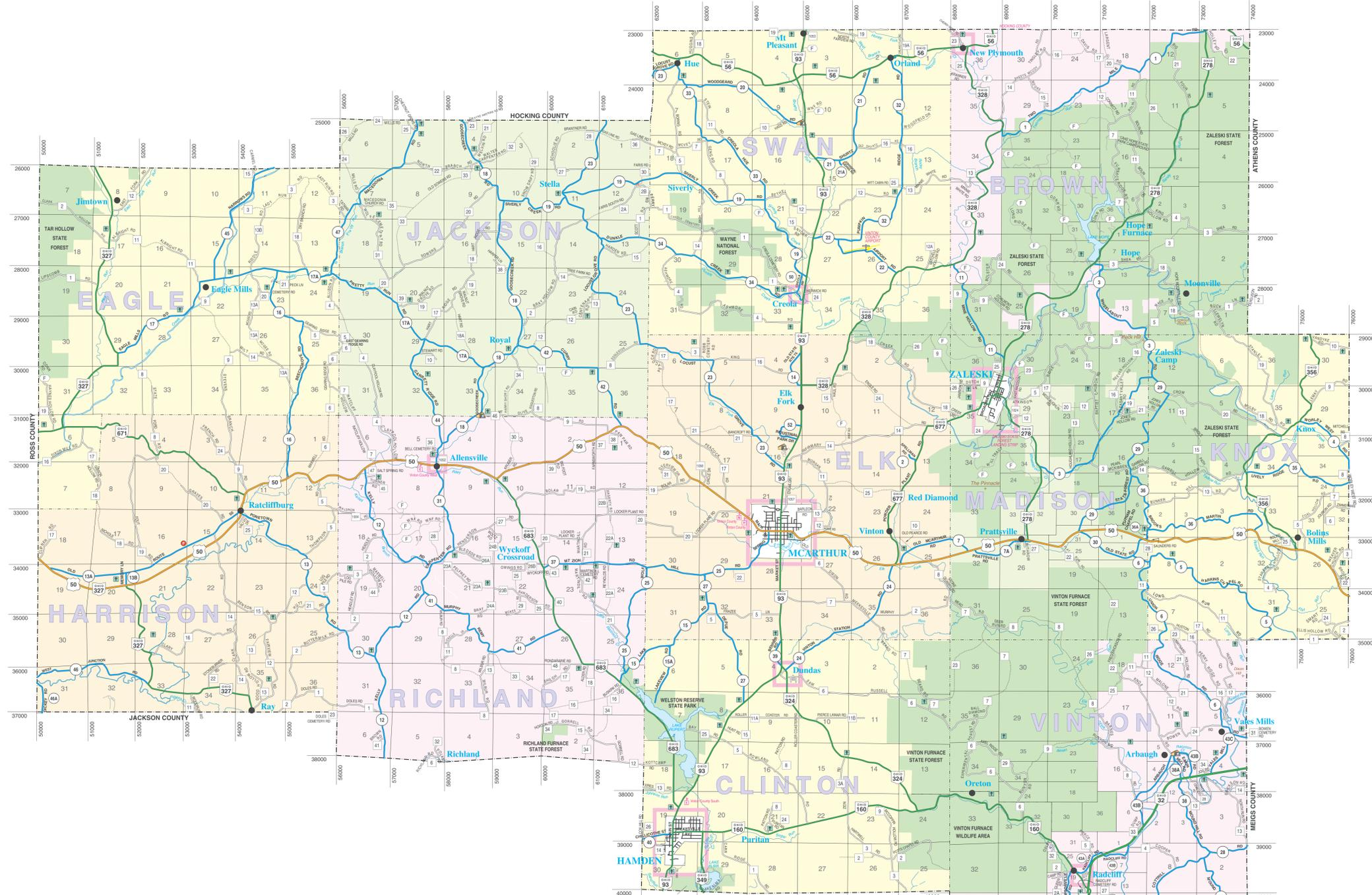
**BROWN** Township  
**HAMDEN** Township  
**Vinton** Village

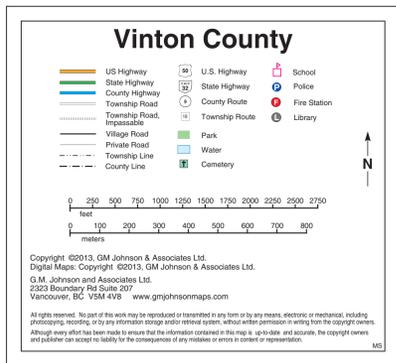
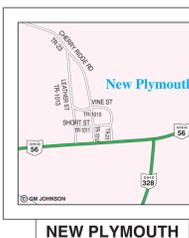
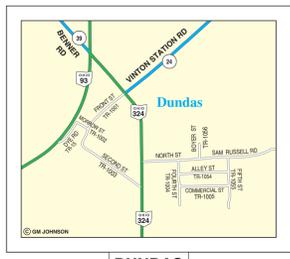
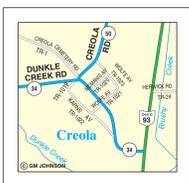
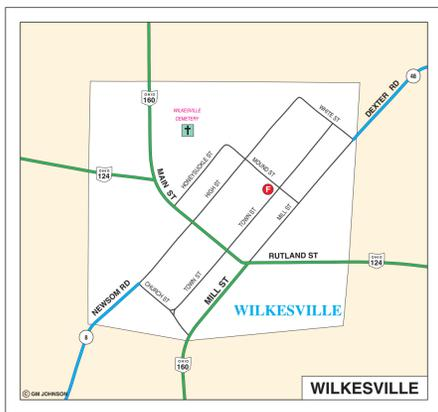
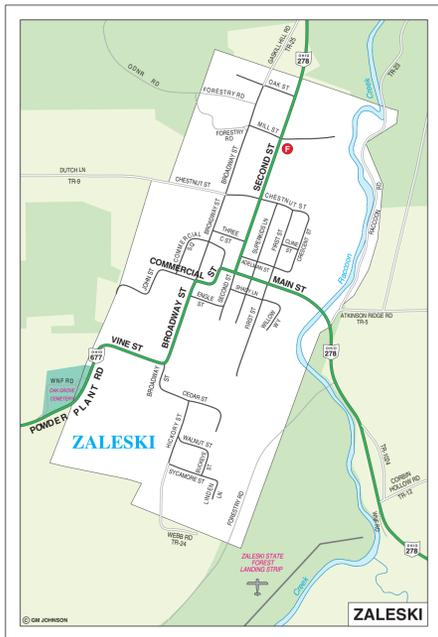
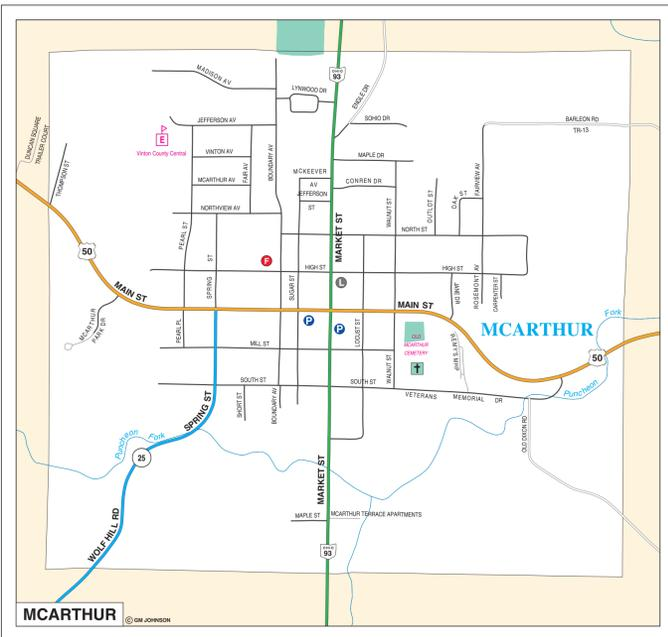
Enlargements

0 1 2 3 miles  
0 1 2 3 kilometers

Copyright ©2013, GM Johnson & Associates Ltd.  
Digital Maps: Copyright ©2013, GM Johnson & Associates Ltd.  
G.M. Johnson and Associates Ltd.  
2023 Boundary Rd Suite 207  
Vancouver, BC V5M 4V8 www.gmjohnsonmaps.com

All rights reserved. No part of this work may be reproduced or transmitted in any form or by any means, electronic or mechanical, including photocopying, recording, or by any information storage and retrieval system, without express permission in writing from the copyright owner. Although every effort has been made to ensure that the information contained in this map is up-to-date and accurate, the copyright owner and publisher can accept no liability for the consequences of any mistakes or errors in content or representation.





**COUNTY ROADS**

No.	Road Name	Location
1	TWO MILE RD	D26
2	SPELLMAN RD	K23
3	WHEELABOUT RD	H28
4	WORLEY WEST RD	K32
5	HARKINS CHAPEL RD	O30
6	UNION RIDGE RD	O24
7	OLD MCARTHUR RD	N23
7A	PRATTSVILLE RD	N24
8	NEWSOM RD	AB29
9	HAWK STATION RD	Y24
10	THOMPSONVILLE RD	X26
11	LAKE RD	P17
12	KELLY RD	M10
13	POMETOWN RD	M7
13A	OLD ROUTE 50	N3
13B	MEMORY LN	O4
14	OLD STATE RTE 75	I20
15	LAKE RD	P17
15A	LAKEVIEW RD	P17
16	BEECHGROVE RD	J8
17	EAGLE MILLS RD	I4
17A	PRETTY RUN RD	H10
18	GOOSECREEK RD	K13
19	SWEETLY CREEK RD	E18
20	WOODGEARD RD	C18
21	SHURTZ RD	E21
21A	JOHNSON-SIDING RD	E21
22	AIRPORT RD	G22
23	LOCUST GROVE RD	B17
24	WINTON STATION RD	P20
25	WOLF HILL RD	O17
26	MINERTON RD	AB25
26A	BUCKEYE BRANCH RD	AB24
27	DEPUJE RD	O19
28	COTTRILL RD	V29
29	STATE FOREST RD	M28
30	OLD STATE RD	N28
31	CARPENTER RD	N12
32	PUMPKIN RIDGE RD	F22
33	CREOLA HUE RD	D19
34	DUNKLE CREEK RD	F16
35	LIVELY RIDGE RD	L31
36	BROOKS MARTIN RD	M29
36A	PUTNAM CHAPEL RD	M28
37	MT ZION RD	N15
38	MOUND HILL RD	V30
38A	EAKIN MILL RD	S29
39	BENNER RD	P20
40	CHILlicothe ST	U16
41	MURPHY REMY RD	O12
42	CURRY RD	I15
43A / 43B South	RADCLIFF RD	U27
43B North	ARBAUGH RD	S29
43C	VALES MILL RD	S30
44	GARRETT RIDGE RD	J11
45	NARROWS RD	F7
46	WEST JUNCTION RD	O2
46A	DICKEY RD	R2
47	MACEDONIA RD	E10
48	DEXTER RD	AA31
50	CREOLA RD	H20
52	INDUSTRIAL PARK DR	K20

**TOWNSHIP ROADS**

No.	Township	Location
11	EAGLE	G5
18	RICHLAND	O15
1054	CLINTON	AA60
4	EAGLE	H9
1059	WILKESVILLE	Z27
5	MADISON	G17
5	MADISON	J25
29	VINTON	R25
1029	VINTON	AD65
7	VINTON	R24
21	ELK	K19
15	MADISON	K27
13	ELK	C61
13	MCARTHUR	M20
8	VINTON	R28
25	CLINTON	R18
7	CLINTON	Q23
38	RICHLAND	Z11
15	HARRISON	O7
12	SWAN	E20
22	WILKESVILLE	X24
39	RICHLAND	L15
21	BROWN	B29
26A	RICHLAND	N12
19	ELK	L17
19	RICHLAND	M14
11	BROWN	E28
25	KNOX	N32
24	SWAN	H25
5	SWAN	D17
24	VINTON	R29
31	VINTON	R31
1056	CLINTON	AA60
28	JACKSON	O13
24A	RICHLAND	D15
2	JACKSON	H14
15	KNOX	K20
22	KNOX	N33
41	RICHLAND	R10
1	BROWN	H30
13	KNOX	M29
16	RICHLAND	O16
2	HARRISON	P9
12	JACKSON	H15
2	VINTON	V26
12	WILKESVILLE	AD26
15	EAGLE	D7
1	CLINTON	U19
20	EAGLE	H8
13	JACKSON	H15
23	BROWN	AB54
23	SWAN	A24
25	JACKSON	C11
1058	ELK	L18
25	WILKESVILLE	Z21
14	HARRISON	O7
2	EAGLE	F2
16	HARRISON	P5
4	JACKSON	I10
4	RICHLAND	K10
5	KNOX	N32
5	KNOX	M32
9	BROWN	H25
1005	CLINTON	AB60
12	BROWN	C28
4	VINTON	U29
12	MADISON	I70
4	WILKESVILLE	AB27
7	WILKESVILLE	AB27
26	CLINTON	U17
18	ELK	I22
18	MADISON	K24
1	SWAN	G28
20	KNOX	J29
23	WILKESVILLE	Z31
17	BROWN	B27
8	MADISON	P25
16	EAGLE	L3
1	HARRISON	O9
1	RICHLAND	R10
23	HARRISON	R9
10	WILKESVILLE	AA26
18	EAGLE	F9
11	WILKESVILLE	AD27
33	VINTON	T28
9	MADISON	J24
23	JACKSON	D13
15	CLINTON	AA58
12	EAGLE	F4
5 & 6	JACKSON	I10
23	MADISON	J26
8	JACKSON	I16
2	KNOX	P33
1	KNOX	P32
14	HAMDEN	O53
14	ELM ST	Q53
24	ELK	J22
1057	ELK	M20
14	VINTON	T31
6	VINTON	S24
12	HARRISON	P8
30	JACKSON	E16
2A	JACKSON	F16
7	FARLEY DR	AD30
37	RICHLAND	L16
2	BROWN	H31
15	WILKESVILLE	AA24
1005	CLINTON	AA61
18	VINTON	V29
18	WILKESVILLE	X29
22	MADISON	N27
1004	CLINTON	AA60
19	HARRISON	M5

**ROAD NAME**

No.	Township	Location
5	ELK	O19
22	VINTON	Q28
24	HARRISON	K6
1001	CLINTON	AA59
7	BROWN	E28
14	KNOX	L29
14	MADISON	G16
36	JACKSON	D16
25	MADISON	B69
5	EAGLE	H9
6	SWAN	J9
8	ELK	D18
17	EAGLE	L4
13	HARRISON	O8
15	RICHLAND	R16
20	HARRISON	L26
5	WILKESVILLE	AD28
22B	CLINTON	L16
15	JACKSON	G16
15	JACKSON	G13
34	JACKSON	K13
18	JACKSON	G13
17	JACKSON	I12
18	JACKSON	U22
13	HARRISON	O8
15	RICHLAND	R16
20	HARRISON	L26
5	WILKESVILLE	AD28
22B	CLINTON	L16
15	JACKSON	G16
15	JACKSON	G13
34	JACKSON	K13
18	JACKSON	G13
17	JACKSON	I12
18	JACKSON	U22
13	HARRISON	O8
1018	VINTON	AC65
10	SWAN	D20
15	ELK	J21
19	EAGLE	J3
2	RICHLAND	O10
27	RICHLAND	N12
23	SWAN	H21
22	BROWN	B30
18	BROWN	G29
34	RICHLAND	R14
13	MADISON	L27
18	SWAN	B18
15	CLINTON	P29
17	KNOX	P29
17	VINTON	P31
21	HARRISON	O8
14	ELK	L20
26	MADISON	J24
34	VINTON	S30
27	WILKESVILLE	AC24
21	KNOX	J29
21	MADISON	K28
6	KNOX	M33
1019	SWAN	X54
20	VINTON	W65
16	WILKESVILLE	AA25
16	ELK	I19
4	BROWN	F29
11	VINTON	Q28
12	CLINTON	S17
1	BROWN	CO24
30	RICHLAND	L13
3	EAGLE	E9
20	BROWN	B28
1013	BROWN	AC54
9	KNOX	J33
9	VINTON	V26
1	EAGLE	G2
19	BROWN	H30
20	ELK	N18
20	RICHLAND	M15
3	HARRISON	O9
3	RICHLAND	O10
11	KNOX	O29
11	MADISON	O29
5	BROWN	H29
28	VINTON	S30
35	JACKSON	F10
1	BROWN	W24
12	VINTON	Q29
21	RICHLAND	N15
42	RICHLAND	N15
14	SWAN	F18
6	HARRISON	L9
44	RICHLAND	N10
23	KNOX	P29
21	VINTON	P29
9	CLINTON	T22
13A	EAGLE	I8
17	MADISON	J26
29	RICHLAND	O13
1020	SWAN	X55
1	WILKESVILLE	AB30
7	SWAN	D18
7	MADISON	O24
7	ELK	O22
21	JACKSON	E13
24	JACKSON	E10
8	WILKESVILLE	AB26
13	BROWN	E24
13	SWAN	E23
8	KNOX	K33
12A	SWAN	G24
26	WILKESVILLE	X28
1017	VINTON	AC65
15	BROWN	C26
11	ELK	L21
13	WILKESVILLE	AD24
1002	CLINTON	AA59
1	JACKSON	K15
46	JACKSON	K13
9	RICHLAND	K15
46	RICHLAND	K13
18	KNOX	J31
2	ELK	O22
38	HARRISON	M4
11	RICHLAND	P12
6	CLINTON	AA60

**ROAD NAME**

No.	Township	Location
22	JACKSON	E11
19	SWAN	B21
13	VINTON	T31
6	MCARTHUR	N20
2	MADISON	O24
10	ELK	N23
16	SWAN	D22
33	JACKSON	E12
19A	SWAN	B23
31	ELK	L17
26B	RICHLAND	N13
32	VINTON	U26
8	CLINTON	T20
38	RICHLAND	K16
17	ELK	J17
3	MADISON	L28
21	EAGLE	H8
23A	RICHLAND	N12
25	JACKSON	E17
28	SWAN	E17
16	KNOX	P30
16	VINTON	P30
5	VINTON	U27
11B	CLINTON	R21
19	MADISON	K28
32	RICHLAND	S12
12	ELK	M21
2	CLINTON	U23
24	CLINTON	T20
24	VINTON	V26
9	WILKESVILLE	AB25
23	WILKESVILLE	E24
27	VINTON	V27
23B	RICHLAND	O13
25	RICHLAND	O14
7	EAGLE	J9
7	JACKSON	J10
7	RICHLAND	K10
29	WILKESVILLE	AB29
16	MADISON	J28
22A	RICHLAND	O16
6	RICHLAND	S11
13B	EAGLE	G7
10	VINTON	W26
14	WILKESVILLE	AB24
3	ELK	I18
21	WILKESVILLE	X27
11A	CLINTON	R19
48	RICHLAND	O14
5	CLINTON	S19
9	VINTON	R27
47	RICHLAND	L10
6	CLINTON	Q21
28	KNOX	N29
27	JACKSON	E15
1	JACKSON	CO24
1003	CLINTON	AA59
3	BROWN	F30
14	BROWN	C26
32	WILKESVILLE	AA28
17	RICHLAND	O14
24	BROWN	AC54
24	KNOX	P32
29	JACKSON	E14
15	SWAN	F20
20	JACKSON	G11
4	KNOX	O31
19	KNOX	I31
3	WILKESVILLE	AC28
8	EAGLE	J5
8	HARRISON	K5
11	SWAN	C18
9	EAGLE	J7
9	HARRISON	L7
10	JACKSON	I11
8	ELK	O24
22	HARRISON	O6
31	WILKESVILLE	AC31
3	JACKSON	F9
5	HARRISON	N8
16	BROWN	B26
30	WILKESVILLE	Z24
1050	RICHLAND	X65
1051	RICHLAND	X65
1052	RICHLAND	X65
1060	CLINTON	L55
1062	CLINTON	L57
14	JACKSON	G15
45	RICHLAND	L10
25	HARRISON	M7
10	KNOX	I33
1010	BROWN	AC55
13	CLINTON	T17
1004	RICHLAND	M9
19	JACKSON	H11
32	JACKSON	E13
3	KNOX	N33
24	MADISON	AB7
8	RICHLAND	O12
13	RICHLAND	O13
14	EAGLE	I7
27	MADISON	N26
25	SWAN	E22
1021	SWAN	X55
1023	SWAN	X55
31	JACKSON	F10
24B	RICHLAND	M13
11	HARRISON	O6
8	KNOX	L33
43	RICHLAND	N14
7	KNOX	M33
1018	VINTON	AC65
3A	CLINTON	T21

**VINTON COUNTY CEMETERIES**

Name	Township	Location	Name	Township	Location	Name	Township	Location	Name	Township	Location
------	----------	----------	------	----------	----------	------	----------	----------	------	----------	----------